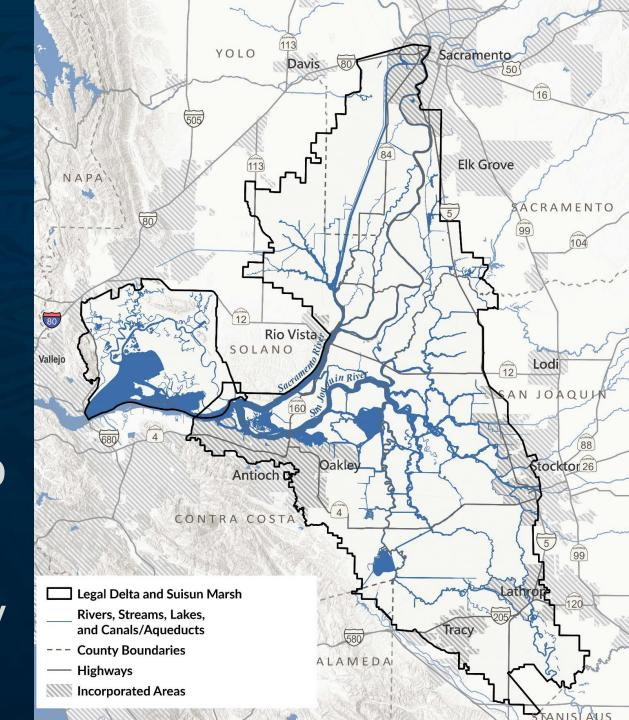
Department of Water Resources January 26, 2023

MULTI-BENEFIT & HABITAT RESTORATION UPDATE

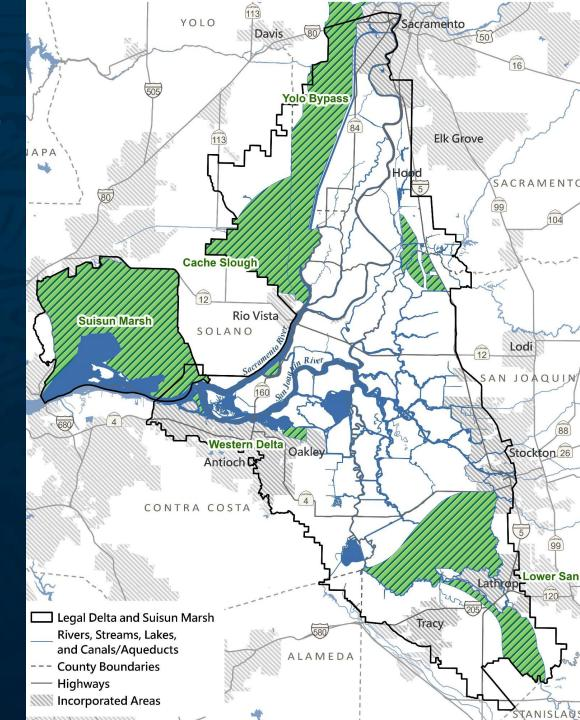
Delta Priorities

- Delta Plan
- CVFPP
- 30x30 Initiative
- Voluntary Agreements
- Water Resiliency Portfolio
- Nature based solutions
- Climate change resiliency



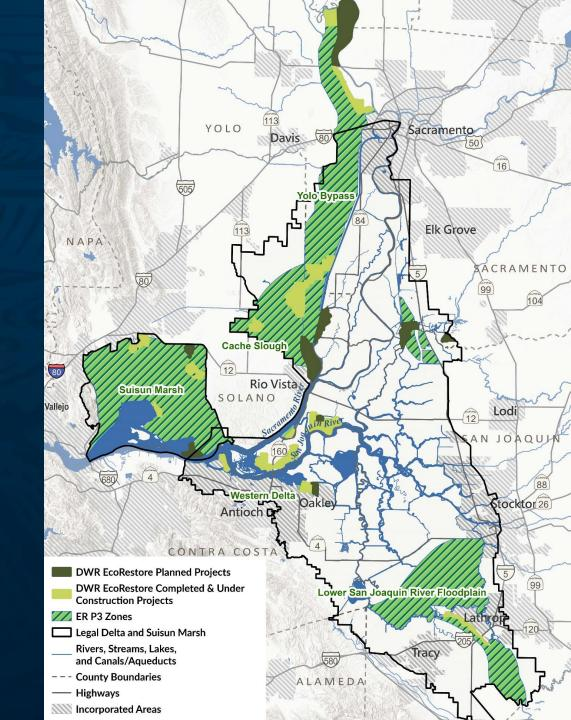
Delta Plan – Chapter 4 Amendment

- Priority habitat areas
- Create 60,000 to 80,000 acres of new functional & diverse habitat



DWR's Multi-benefit Habitat Restoration

- Best available science
- Multi-benefits
- Mix of habitat types
- Land stewardship



Alignment with **Priority Areas** Cache Slough Rio Vista Suisun Marsh SOLANO Vallejo win River Yolo Bypass 84 Western Delta Oakley Antioch C

Habitat Created & Enhanced

NON-TIDAL WETLAND CREATED UNDERWAY AND COMPLETED: 2,000 ACRES TIDAL AND SUBTIDAL HABITAT PLANNED BY 2030: 2,800 ACRES UNDERWAY AND COMPLETED: 10,000 ACRES PLANNED BY 2030: 14,000 ACRES UNDERWAY + COMPLETED 28,000 **PLANNED BY 2030:** FLOODPLAIN RESTORATION 36,500 UNDERWAY AND COMPLETED: 16,000 ACRES **ACRES** PLANNED BY 2030: 18,500 ACRES RIPARIAN AND UPLAND HABITAT UNDERWAY AND COMPLETED: 875 ACRES PLANNED BY 2030: 1,600 ACRES







Sacramento YOLO Elk Grove NAPA ACRAMENTO Rio Vista Lodi Antioch Oakley Stocktor 26 DWR EcoRestore Planned Projects **DWR EcoRestore Completed & Under** Lower San Joaquin River Floodplain **Construction Projects ER P3 Zones** Legal Delta and Suisun Marsh Rivers, Streams, Lakes, and Canals/Aqueducts **County Boundaries** ALAMEDA — Highways Incorporated Areas

Fremont Weir & Big Notch



Upper & Lower Elkhorn



YOLO Sacramento Elk Grove Rio Vista Western Delta Stocktor 26 DWR EcoRestore Planned Projects **DWR EcoRestore Completed & Under** Lower San Joaquin River Floodplain **Construction Projects ER P3 Zones** Legal Delta and Suisun Marsh Rivers, Streams, Lakes, and Canals/Aqueducts **County Boundaries** — Highways Incorporated Areas

Cache Slough Lookout Slough





YOLO Sacramento Elk Grove NAPA ACRAMENTO Rio Vista Lodi Antioch C Oakley Stocktor 26 DWR EcoRestore Planned Projects **DWR EcoRestore Completed & Under** Lower San Joaquin River Floodplain Construction Projects **ER P3 Zones** Legal Delta and Suisun Marsh Rivers, Streams, Lakes, Tracy and Canals/Aqueducts --- County Boundaries ALAMEDA — Highways Incorporated Areas

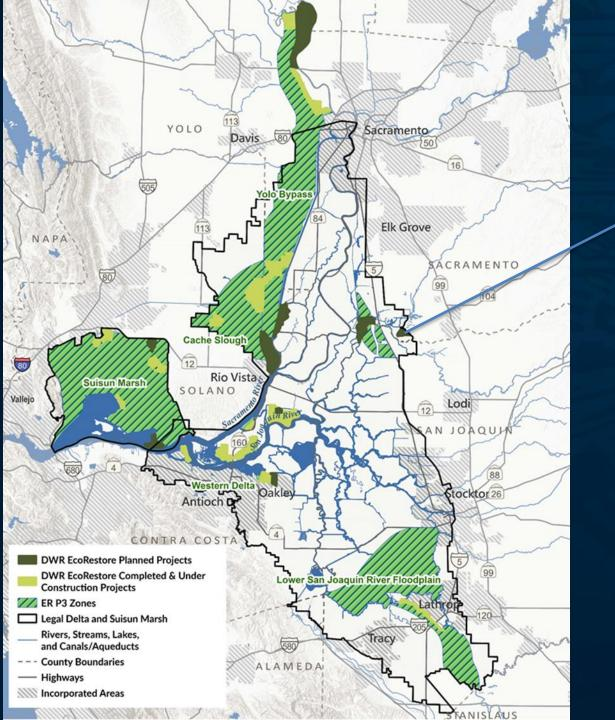
Prospect Island



Sacramento YOLO Elk Grove ACRAMENTO Rio Vista Lodi Antioch C Stocktor 26 DWR EcoRestore Planned Projects **DWR EcoRestore Completed & Under** Lower San Joaquin River Floodplain **Construction Projects ER P3 Zones** Legal Delta and Suisun Marsh Rivers, Streams, Lakes, and Canals/Aqueducts --- County Boundaries ALAMEDA — Highways Incorporated Areas

Western Delta Dutch Slough





Timing is everything! Grizzly Slough

